# Jelgava city for development

# Jelgava today

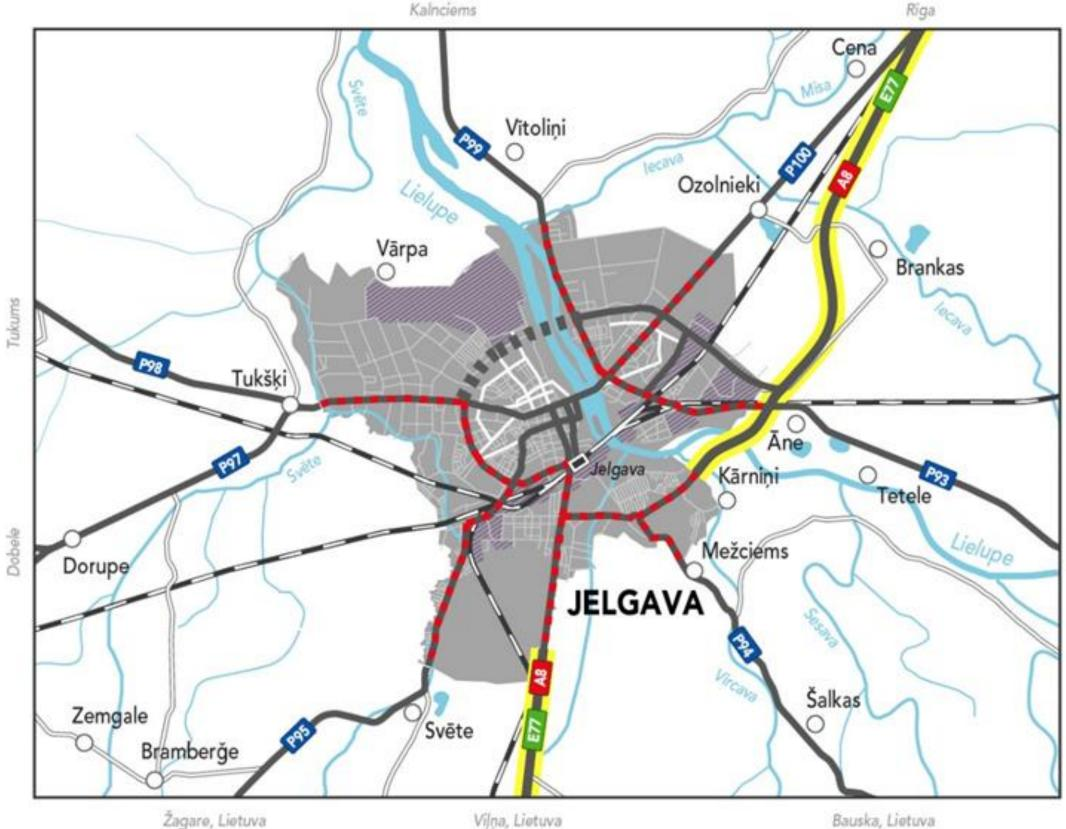
- Total area **60,3 km**<sup>2</sup>
- Distance to capital Riga 42 km
- Population (2024) **59 303**, including **37 553** of working age
- Number of employed Jelgava inhabitants (2024) 33 050, including employed in Riga – 11 627
- Work places in Jelgava (2024) **25 517**
- The average monthly gross salary in public sector (2024) –
   **1584 EUR** (in Latvia **1795 EUR**, in Riga **1913 EUR**)
- Average unemployment rate (2024) **3,3%**
- Ranked as the 8th best European micropolitan city in the Foreign Direct Investment Strategy 2025 (Financial Times "fDi Magazine")



# Jelgava – logistics center

The advantageous geographical location – the intersection of transit roads and railways, the close distance to the capital Riga – has contributed to the development of Jelgava as an industrial city and one of the most important transit centers of the country





Jelgava has the potential to develop into an efficient multimodal logistics center using various types of transport options

Vilna, Lietuva

Bauska, Lietuva

# **Territories for industrial development in Jelgava**

Historically, industrial territories have developed along railway lines and main roads



Developed food, woodworking, mechanical engineering and metalworking, plastic processing industries



#### Main tasks for municipality:

- development of road and engineering infrastucture
- ensuring accessibility of energy
- ensuring accessibility of different
- transport modes and their intermodality



Zemgale Industrial Park

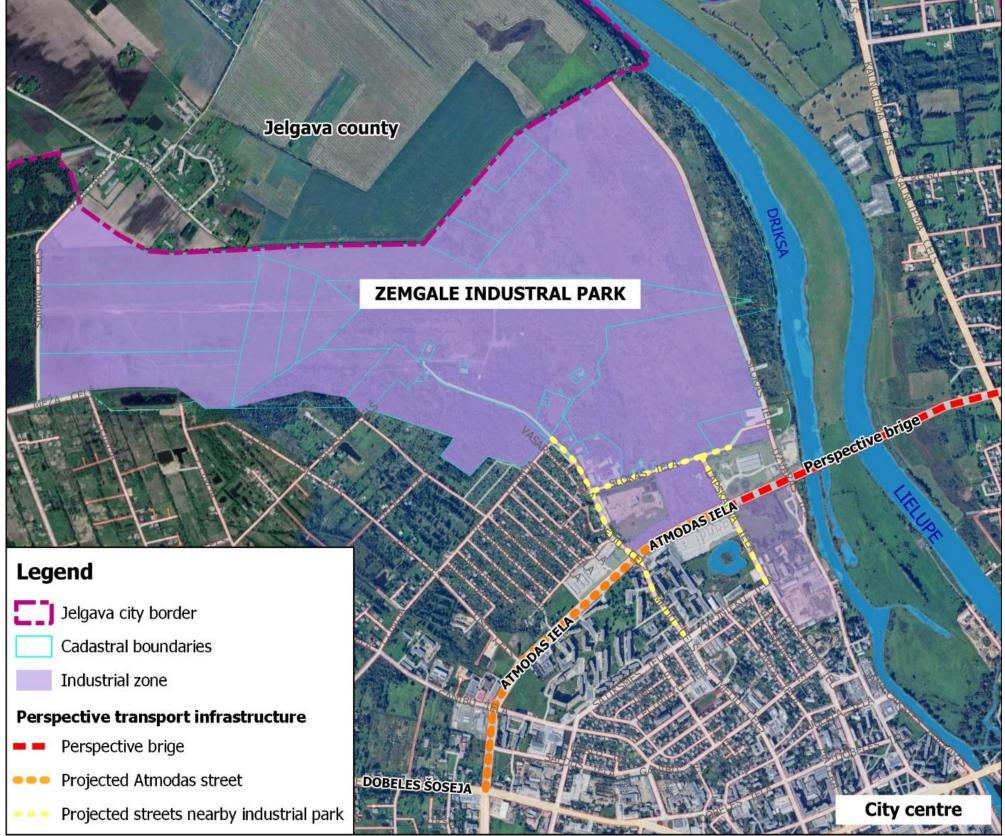
Lielupe Industrial Park

#### Legend

- **II** Jelgava city border
  - Industrial territories
  - Main streets
  - Railway

# Development of Zemgale Industrial Park (ZIP)

The largest potential for the utilization of free (undeveloped) land in Jelgava is in the former airfield territory, covering an area of **350 hectares**, where the Zemgale Industrial Park is planned to be established. The territory belongs to the municipality, available for local and international companies.



## **Desired smart industries in ZIP**

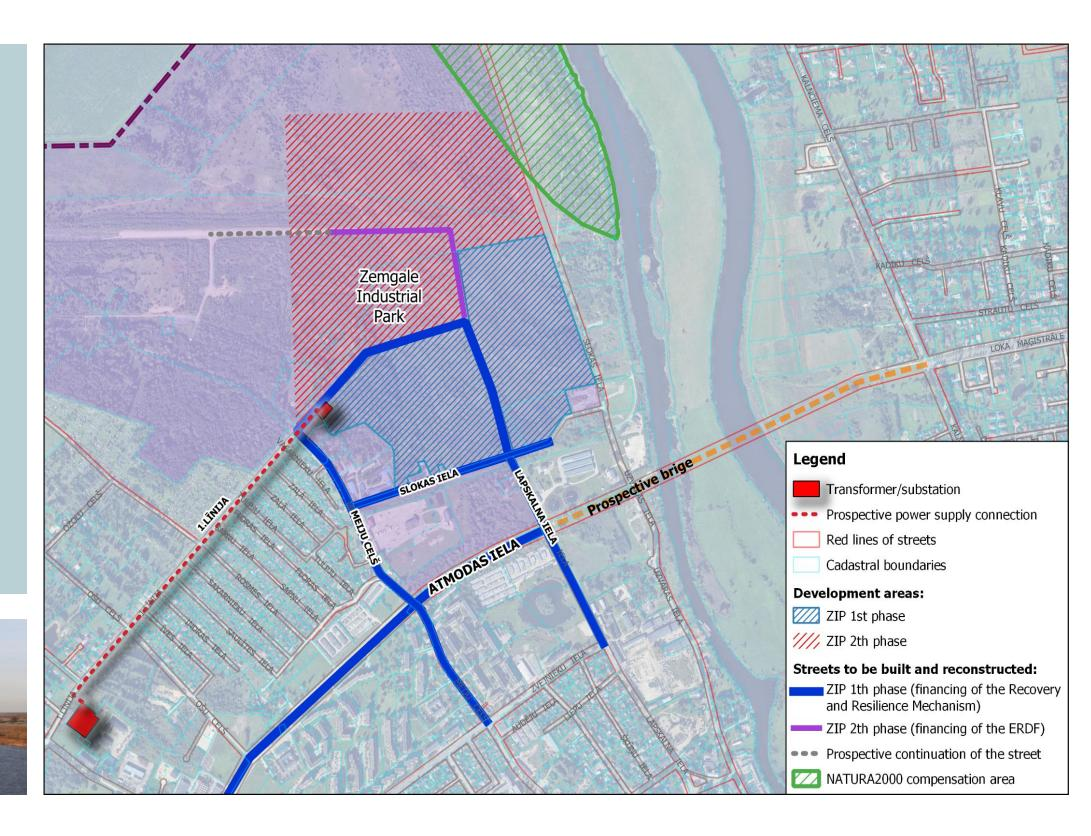
<b>Bio-economy</b>	Smart materials,	Leg
	technologies and	[]
	engineering systems	
Smart-energy	Information and	Pers
	communication	
	technologyes	

## Development of road and engineering infrastructure for ZIP (2024 – 2026)

#### **Development of ZIP till 2026 by municipality:**

- Construction and reconstruction of street sections of Atmodas, Slokas, Lapskalna and Meiju streets (length of renovated streets -5,7 km)
- Construction and reconstruction of engineering infrastructure – rain water drainage, water supply, electricity, electronic communication networks, lightning
- Total planned funding ~26 mil. EUR, including financing of The Recovery and Resilience Facility - 20 mil. EUR

Planned availability of renewable energy (sun and wind) – 16 MW



# Why in Jelgava? SMART CITY

#### Skilled workforce, researches and innovations

f0

- The city is home to Latvia University of Life Sciences and Technologies and its research institutions
- 2 professional educational institutions
- Municipality Adult Education Institution
   "Zemgale Region Competence
   Development Center"

#### **Business support**

- Improvement of the transport and engineering infrastructure necessary for business development in industrial and degraded areas
- Business Incubator Services
- Consultative support



### **Attractive urban environment**

- Friendly environment for families with children renovated schools, kindergartens, resting places
   Safety solutions (traffic organization, video surveillance, Municipal Operational Information Centre)
  - New housing is being built
  - The municipality continues to improve the city's public infrastructure by using the possibilities of EU funds

Jelgava City Municipality
Lielā street 11, Jelgava, LV-3001
+371 63005522; +371 29196462
jelgava.lv
invest@jelgava.lv



*Facebook* @Jelgavas pilsēta



*Instagram* @jelgavas\_pilseta



Х



@Jelgavas pilsēta



Youtube

@JelgavaLV